



REGIONAL SPECIALISED METEOROLOGICAL CENTRE-TROPICAL CYCLONES, NEW DELHI

TROPICAL CYCLONE ADVISORY NO. 10

FROM: RSMC TROPICAL CYCLONES NEW DELHI DATED 04.12.2023

FROM: RSMC -TROPICAL CYCLONES, NEW DELHI

TO: STORM WARNING CENTRE, NAYPYI TAW (MYANMAR)
STORM WARNING CENTRE, BANGKOK (THAILAND)
STORM WARNING CENTRE, COLOMBO (SRILANKA)
STORM WARNING CENTRE, DHAKA (BANGLADESH)
STORM WARNING CENTRE, KARACHI (PAKISTAN)

METEOROLOGICAL OFFICE, MALE (MALDIVES)

OMAN METEOROLOGICAL DEPARTMENT, MUSCAT (THROUGH RTH JEDDAH)

YEMEN METEOROLOGICAL SERVICES, REPUBLIC OF YEMEN (THROUGH RTH JEDDAH)

NATIONAL CENTRE FOR METEOROLOGY, UAE (THROUGH RTH JEDDAH)

PRESIDENCY OF METEOROLOGY AND ENVIRONMENT, SAUDI ARABIA (THROUGH RTH JEDDAH)

IRAN METEOROLOGICAL ORGANISATION, (THROUGH RTH JEDDAH)
QATAR METEOROLOGICAL DEPARTMENT (THROUGH RTH JEDDAH)

TROPICAL CYCLONE ADVISORY NO. 10 FOR NORTH INDIAN OCEAN (THE BAY OF BENGAL AND ARABIAN SEA) VALID FOR NEXT 120 HOURS ISSUED AT 0630 UTC OF 04.12.2023 BASED ON 0300 UTC OF 04.12.2023

SUB: CYCLONIC STORM "MICHAUNG" (PRONOUNCED AS "MIGJAUM") OVER WEST CENTRAL AND ADJOINING SOUTHWEST BAY OF BENGAL OFF SOUTH ANDHRA PRADESH AND NORTH TAMILNADU COASTS INTENSIFIED INTO A SEVERE CYCLONIC STORM

THE CYCLONIC STORM "MICHAUNG" (PRONOUNCED AS "MIGJAUM") OVER WESTCENTRAL AND ADJOINING SOUTHWEST BAY OF BENGAL OFF SOUTH ANDHRA PRADESH AND ADJOINING NORTH TAMILNADU COASTS MOVED NORTHWESTWARDS WITH A SPEED OF 08 KMPH DURING PAST 06 HOURS, INTENSIFIED INTO A SEVERE CYCLONIC STORM OVER THE SAME REGION AND LAY CENTERED AT 0300 UTC OF TODAY, THE 4TH DECEMBER, 2023, NEAR LATITUDE 13.3°N AND LONGITUDE 81.0°E, ABOUT 90 KM EAST-NORTHEAST OF CHENNAI (43279), 170 KM SOUTHEAST OF NELLORE (43245), 200 KM NORTHEAST OF PUDUCHERRY (43331),300 KM SOUTH-SOUTHEAST OF BAPATLA (43220) AND 320 KM SOUTH OF MACHILIPATNAM (43185).

IT IS LIKELY TO INTENSIFY GRADUALLY AND MOVE NEARLY NORTHWARDS ALMOST PARALLEL AND CLOSE TO SOUTH ANDHRA PRADESH COAST AND CROSS SOUTH ANDHRA PRADESH COAST BETWEEN NELLORE AND MACHILIPATNAM, CLOSE TO BAPATLA BY 0600 UTC OF 5^{TH} DECEMBER AS A **SEVERE CYCLONIC STORM** WITH A MAXIMUM SUSTAINED WIND SPEED OF 90-100 KMPH GUSTING TO 110 KMPH.

TRACK AND INTENSITY FORECASTS:

DATE/TIME (UTC)	POSITION (LAT. ⁰N/ LONG. ºE)	MAXIMUM SUSTAINED SURFACE WIND SPEED (KMPH)	CATEGORY OF CYCLONIC DISTURBANCE
04.12.23/0300	13.3/81.0	85-95 KMPH GUSTING TO 105 KMPH	SEVERE CYCLONIC STORM
04.12.23/0600	13.7/80.8	90-100 KMPH GUSTING TO 110 KMPH	SEVERE CYCLONIC STORM
04.12.23/1200	14.2/80.6	95-105 KMPH GUSTING TO 115 KMPH	SEVERE CYCLONIC STORM
04.12.23/1800	14.7/80.5	95-105 KMPH GUSTING TO 115 KMPH	SEVERE CYCLONIC STORM
05.12.23/0000	15.4/80.4	90-100 KMPH GUSTING TO 110 KMPH	SEVERE CYCLONIC STORM
05.12.23/1200	16.3/80.6	70-80 KMPH GUSTING TO 90 KMPH	CYCLONIC STORM
06.12.23/0000	17.1/81.1	50-60 KMPH GUSTING TO 70 KMPH	DEEP DEPRESSION
06.12.23/1200	17.8/81.8	35-45 KMPH GUSTING TO 55 KMPH	DEPRESSION

INSAT-3D IMAGERY AT 0300 UTC OF 4^{TH} DECEMBER, INDICATES THE ORGANISATION OF CLOUD MASS. ASSOCIATED INTENSITY IS T3.0. ASSOCIATED SCATTERED TO BROKEN LOW/MEDIUM CLOUDS WITH EMBEDED INTENSE TO VERY INTENSE CONVECTION LAY OVER SOUTH-WESTAND ADJOINING WEST-CENTRAL BAY OF BENGAL BETWEEN LATITUDE 10.0°N TO 18.0°N LONGITUDE 80.0E TO 87.0E. MINIMUM CLOUD TOP TEMPERATURE IS MINUS 93 DEGREE CELSIUS.

ASSOCIATED MAXIMUM SUSTAINED WIND SPEED IS 45 KNOTS GUSTING TO 55 KNOTS. ESTIMATED CENTRAL PRESSURE IS 994 HPA. SEA CONDITION IS LIKELY TO BE HIGH OVER THE SOUTHWEST BAY OF BENGAL.

MADDEN JULIAN OSCILLATION (MJO) IS CURRENTLY IN PHASE 4 WITH AMPLITUDE GREATER THAN 1. SEA SURFACE TEMPERATURE IS 28° C AROUND SYSTEM. TROPICAL CYCLONE HEAT POTENTIAL IS 60-70 KJ/CM² OVER SOUTHWEST BOB. THE NCICS BASED FORECASTS FOR EQUATORIAL WAVES INDICATE STRENGTHENING OF WESTERLY WINDS ALONGWITH PRESENCE OF EQUATORIAL ROSSBY WAVES & MJO OVER SOUTH BOB AND EASTERLY WINDS OVER CENTRAL BOB TILL 4^{TH} DECEMBER. ALL THESE LARGE SCALE FEATURES ARE FAVOURABLE FOR FURTHER INTENSIFICATION OF THE SYSTEM.

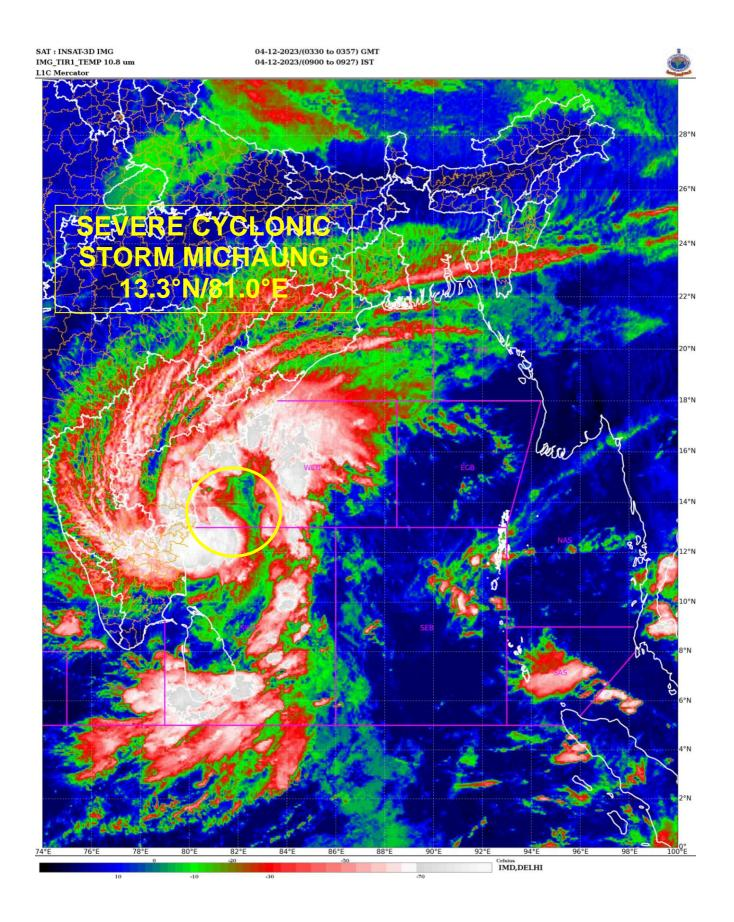
CURRENT ENVIRONMENTAL FEATURES INDICATE, THE LOW LEVEL VORTICITY OF ABOUT 200X10⁻⁶S⁻¹ AROUND SYSTEM CENTRE WITH VERTICAL EXTENSION UPTO 200 HPA LEVEL. THE VORTICITY FIELD SHOWS NO TILTING WITH HEIGHT. POSITIVE LOW LEVEL CONVERGENCE IS ABOUT 40 X 10⁻⁵ S⁻¹ TO THE EAST OF SYSTEM CENTRE. POSITIVE UPPER LEVEL DIVERGENCE IS ABOUT 30 X 10⁻⁵ S⁻¹ TO THE NORTHEAST OF THE SYSTEM CENTRE WITH LESS DIVERGENCE EQUATORWARD. THERE IS MINIMAL CHANGE IN WIND SHEAR AND IS ABOUT 10-20 KNOTS OVER SOUTHWEST BOB. TOTAL PRECIPITABLE WATER IMAGERY IS INDICATING WARM MOIST AIR ADVECTION FROM NORTH AND NORTHEAST SECTOR.

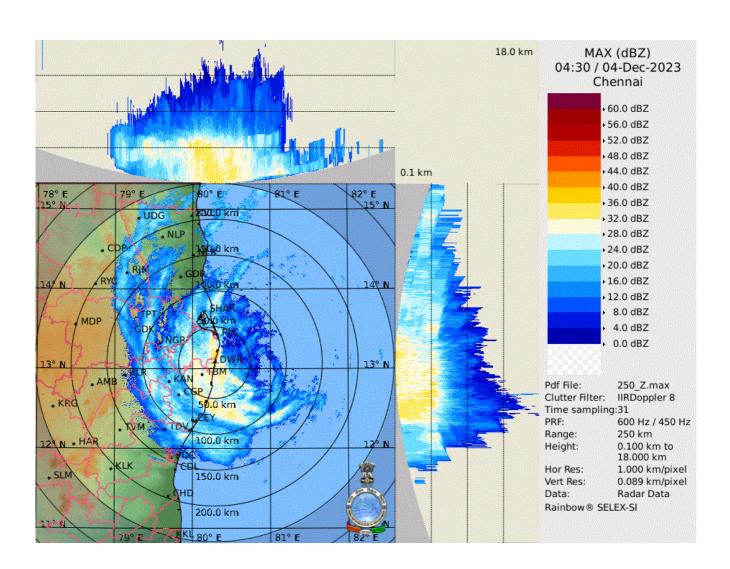
UPPER TROPOSPHERIC RIDGE RUNS ALONG 14° N. THE SYSTEM IS CLOSER TO THE RIDGE AND HENCE WOULD MOVE NEARLY NORTHWARDS TILL 5^{TH} DECEMBER 0000 UTC AND RECURVE NORTHEASTWARDS THEREAFTER. UPPER TROPOSPHERIC WINDS ARE OF THE ORDER OF 50-60 KNOTS OVER NORTH ANDHRA PRADESH AND ODISHA COASTS. IT WOULD LEAD TO HIGHER WIND SHEAR.

MOST OF THE MODELS ARE INDICATING INTIAL NORTHWESTWARDS MOVEMENT TOWARDS ANDHRA PRADESH COAST. THE LANDFALL POINT IS VARYING BETWEEN LATITUDE 15.1-15.7 $^{\circ}$ N/80.0-80.3 $^{\circ}$ E. THE LANDFALL TIME IS VARYING BETWEEN 5 $^{\text{TH}}$ /0000 UTC TO 5 $^{\text{TH}}$ /0900 UTC.

CONSIDERING ALL THE ABOVE, THE SEVERE CYCLONIC STORM IS LIKELY TO INTENSIFY GRADUALLY AND MOVE NEARLY NORTHWARDS ALMOST PARALLEL AND CLOSE TO SOUTH ANDHRA PRADESH COAST AND CROSS SOUTH ANDHRA PRADESH COAST BETWEEN NELLORE AND MACHILIPATNAM, CLOSE TO BAPATLA BY 0600 UTC OF $5^{\rm TH}$ DECEMBER AS A **SEVERE CYCLONIC STORM** WITH A MAXIMUM SUSTAINED WIND SPEED OF 90-100 KMPH GUSTING TO 110 KMPH.

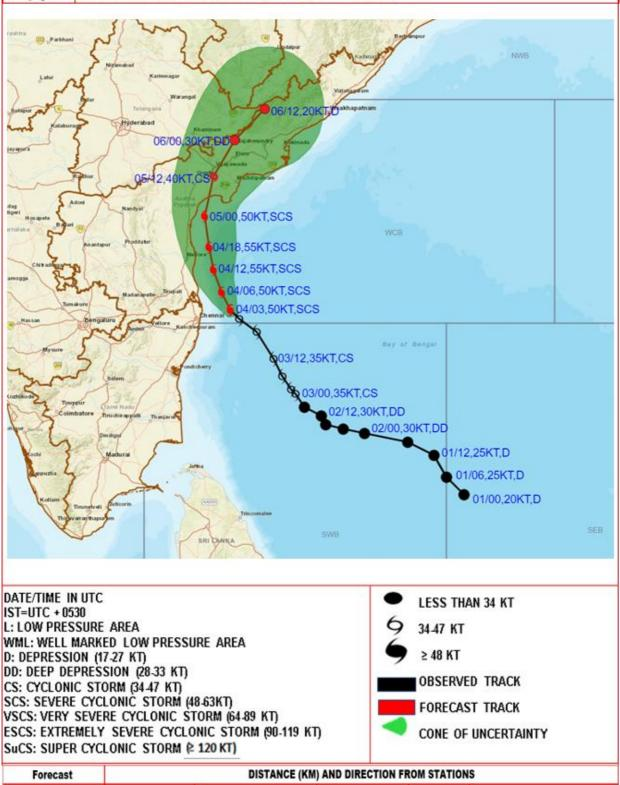
(SHIBIN BALAKRISHNAN) SCIENTIST-D RSMC NEW DELHI








OBSERVED AND FORECAST TRACK ALONGWITH CONE OF UNCERTAINITY IN ASSOCIATION WITH SEVERE CYCLONIC STORM "MICHAUNG" OVER WESTCENTRAL & ADJOINING SOUTHWEST BAY OF BENGAL BASED ON 0300 UTC (0830 IST) OF 4TH DECEMBER 2023.



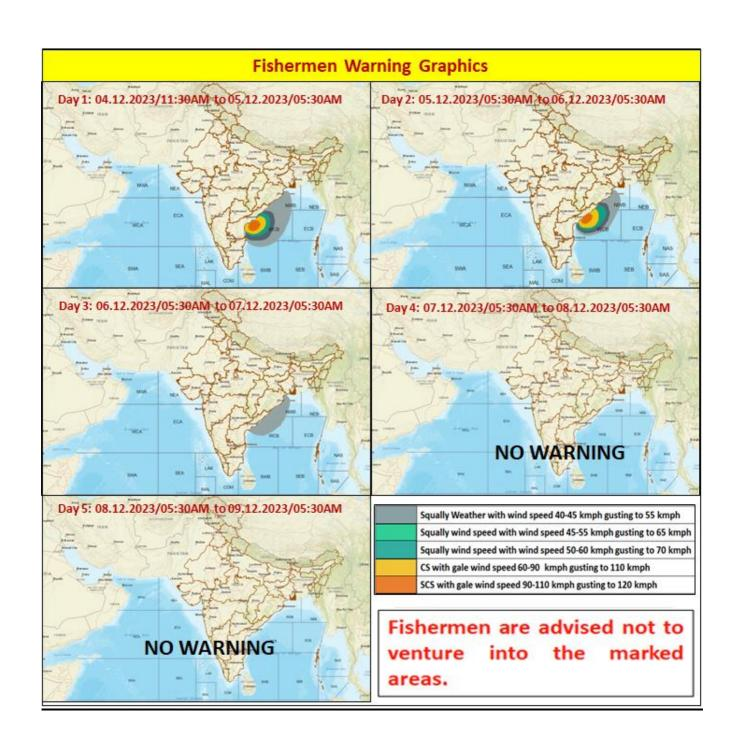
Forecast	DISTANCE (KM) AND DIRECTION FROM STATIONS					
Date and Time (UTC)	CHENNAI/MINAMB AKKAM	NELLORE	MO PONDICHERRY	BAPATLA	MACHILIPATNAM/ FRANCHPET	
04.12.23/0300	100, ENE	160, SE	200, NE	290, SSE	320, S	
05.12.23/0000	270, N	120, NNE	390, N	60, S	110, SW	
06.12.23/0000	470, NNE	320, NNE	590, NNE	150, NNE	110, N	



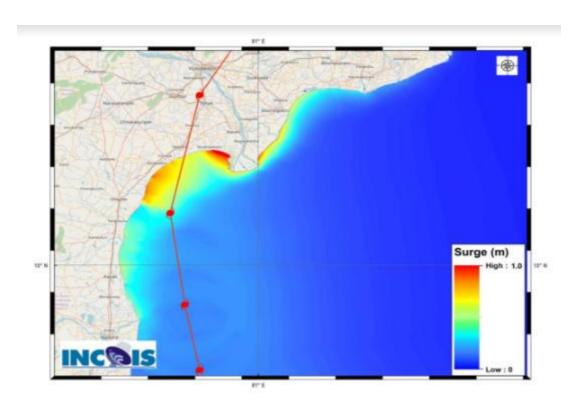
OBSERVED AND FORECAST TRACK ALONGWITH CONE OF UNCERTAINITY IN ASSOCIATION WITH SEVERE CYCLONIC STORM "MICHAUNG" OVER WESTCENTRAL & ADJOINING SOUTHWEST BAY OF BENGAL BASED ON 0300 UTC (0830 IST) OF 4TH DECEMBER 2023.



Forecast	DISTANCE (KM) AND DIRECTION FROM STATIONS					
Date and Time (UTC)	CHENNAI/MINAMB AKKAM	NELLORE	MO PONDICHERRY	BAPATLA	MACHILIPATNAM/ FRANCHPET	
04.12.23/0300	100, ENE	160, SE	200, NE	290, SSE	320, S	
05.12.23/0000	270, N	120, NNE	390, N	60, S	110, SW	
06.12.23/0000	470, NNE	320, NNE	590, NNE	150, NNE	110, N	



Storm Surge Warning Graphics based on Forecast Track



STORM SURGE HEIGHT INFORMATION:

^{*} The below listed surge heights are over and above astronomical tide.

MANDAL/TALUK	DISTRICT	STATE/UNION TERRITORY	NEARESTPLACE OF HABITATION	STORM SURGE (m)	EXPECTED INUNDATION EXTENT (km)
Repalle	Guntur	Andhra Pradesh	Repalle	0.4-1.0	Upto 0.25
Avanigadda	Krishna	Andhra Pradesh	Ramakrishnapuram	0.3-0.8	Upto 0.20
Machilipatnam	Krishna	Andhra Pradesh	Perupalem	0.2-0.8	Upto 0.15
Chirala	Prakasam	Andhra Pradesh	Kotha Peta(Rural)	0.4-0.6	Upto 0.12
Kovvur	Nellore	Andhra Pradesh	Isakapalle	0.3-0.5	Nill
Ongole	Prakasam	Andhra Pradesh	Kanuparthi	0.2-0.5	Upto 0.13
Sullurpeta	Nellore	Andhra Pradesh	Pudilayadoruvu	0.2-0.6	Upto 0.18

Hazard Map with CYCLONIC STORM "MICHAUNG" Over Southwest Bay of Bengal

